#### Use of the results of FIS/FFM training – Present status and future plan

#### Paulus M. Shikongo Directorate of Forestry Ministry of Agriculture, Water and Forestry Namibia





Directorate of Forestry Ministry of Agriculture, Water and Forestry

EWG-FIS/FFM meeting | Kasane, Botswana | 24-27 Feb. 2020

# Use of results of FIS training

#### Present status

- Explored Forest Distribution Map (FDM) 2015 as base map for Namibia
- Pre- classification for Landsat 8 Mosaic images at National level
- Started with field validation and covered 6 region out of 14 (using tablet pc, ODK form)
- Introduced colleagues to GEE plat form



# Future plan for FIS

Explore GEE (more advanced training)
Produce the Forest Distribution Map as baseline base

- Generate Forest Change (Gain and Loss)
- Feed RFIS with annual data
- Conduct National Forest Inventory

## **Advanced Fire Information System**









Daily active fire

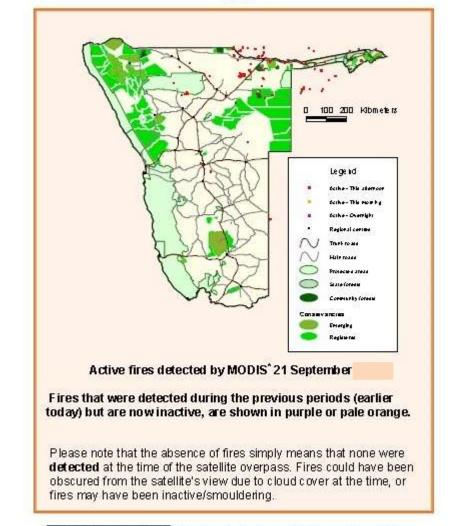
bulletin report

Country

overview





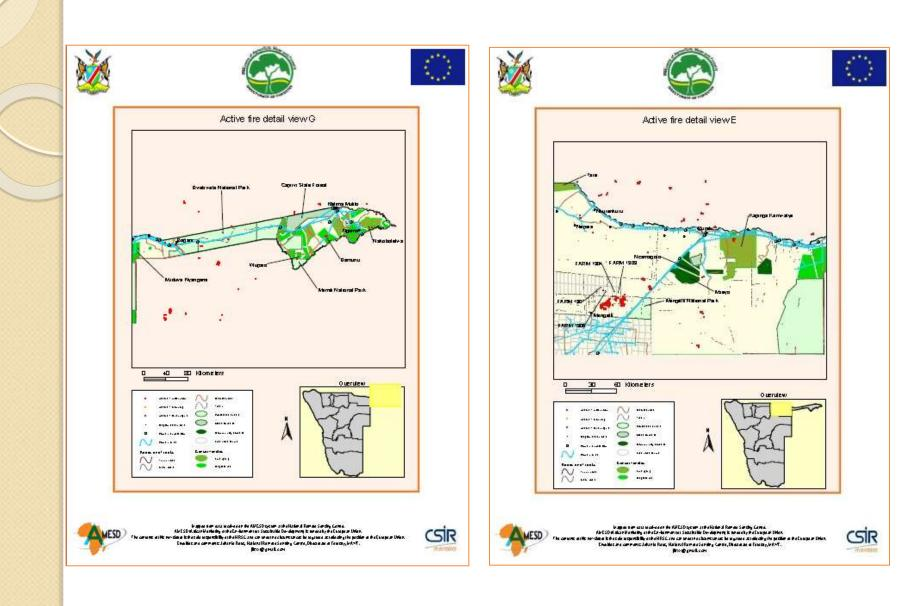


MODIS - Noderate Resolution Imaging Spectroradiometer, flown on NASA's Aqua and Terra satellites

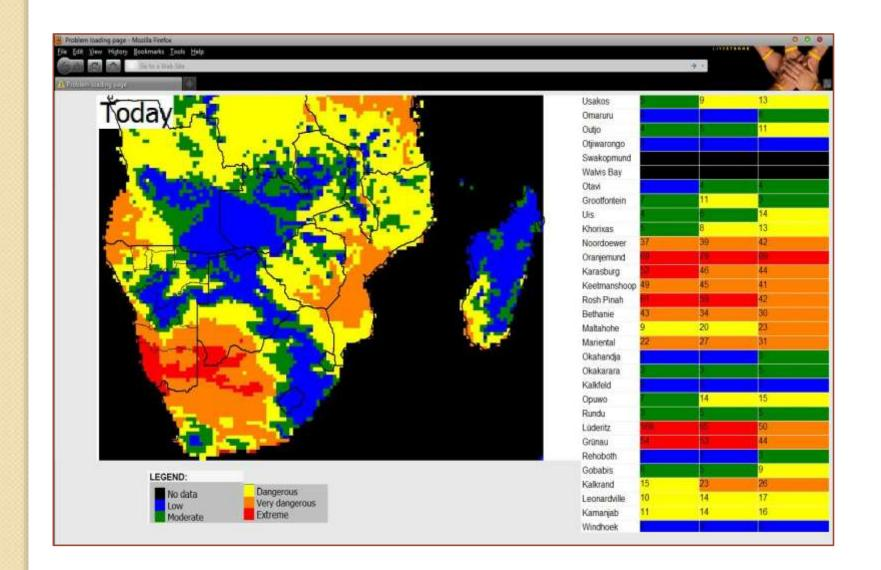


ybgas teorada useres o Boh MES Oxyberal Bohden (Brezh Zerang Gede, MAE SOIA) ar Morkeng of Bohd xerrel (a Subarab Deskyrel) (a hanse by) hologone Uran. Hocorieb si Bonen Ales albezhingen blig, kille MZ ar sa ran er ea anarberad benganse a albeda (hoga de si Bolageer Leve. E mann er correcto John Fillen, faltana Hende Secong Cente, Desda bel Gasto, MAVE. (hocorieb Secong Cente, Desda bel (kara).



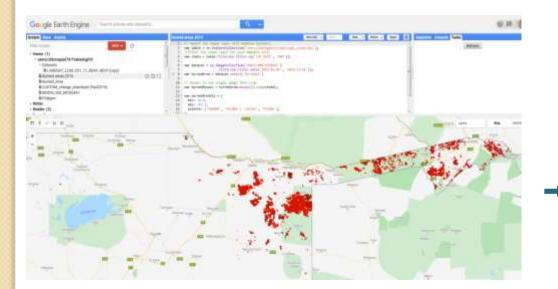


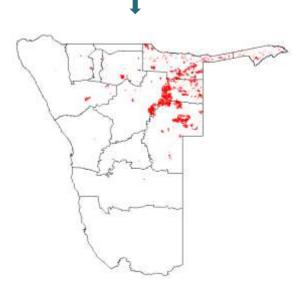
#### Fire Danger forecast map and table



#### Monthly Burned Area Mapping







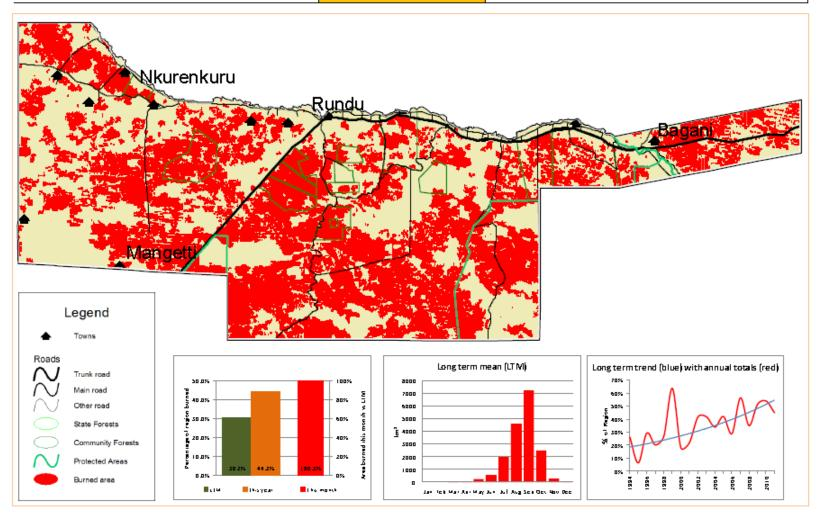
Burned Areas per month (Shapefile)

# Monthly Burned Area Report

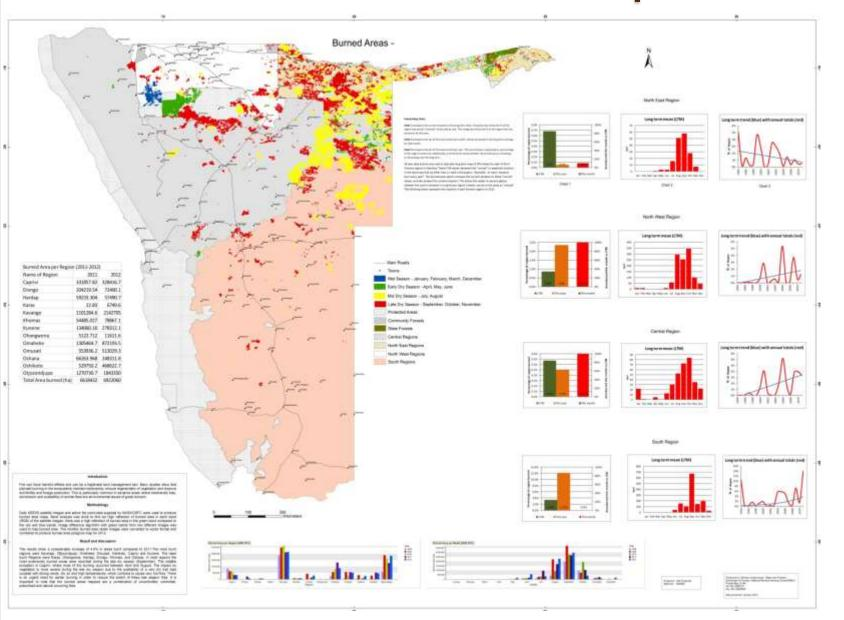
BURNED AREA – KAVANGO REGION 1 JANUARY TO 31 SEPTEMBER

Burned area to date: 21405 km<sup>2</sup> Burned area this month: 13048 km<sup>2</sup>

Mapped by the NRSC from sate lite images received on the AMESD system. Queries and comments to DrJohan le Roux jilnx@gmail.com



## Annual Burned Areas Report





### **Clients/Users**

- MAWF
- Line Ministry
- Farmers
- Municipalities
- Media
- Nampower



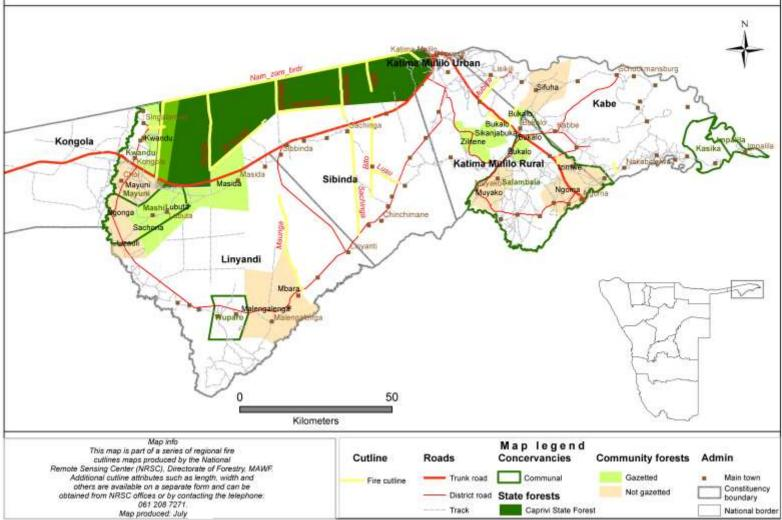






### Fire breaks

#### REGIONAL FIRE CUTLINES: ZAMBEZI REGION





# **THANK YOU**

